# Antwerp Park Management

Christian Ysenbaardt
Park & Green Departement – Antwerp
14/08/2018

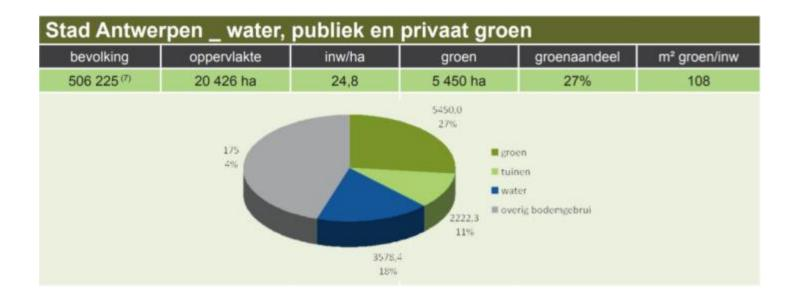


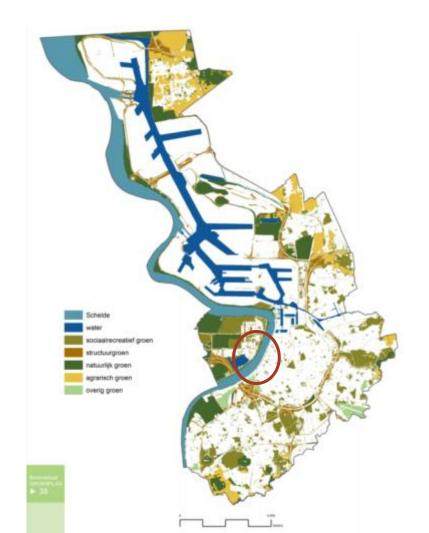















### Antwerp today – Parks

- 52 'large' parks (> 2 ha) and 11 cemeteries
  - Total = 794 ha
  - Largest park 'Nachtegalenpark' = 97 ha
  - Largest cemetery 'Schoonselhof' = 84 ha
- > 80 'smaller' parks, pocket parks, ...

#### Park Management & Maintenance Plan



#### Park Management & Maintenance Plan

#### Content

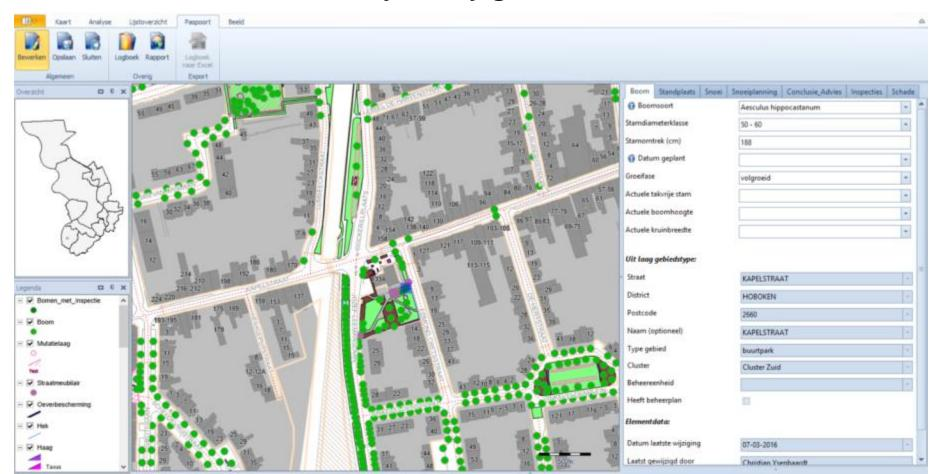
- Description and Inventory
  - General description and Historical context
  - Ecology (fauna, flora, biodiversity, ecosystem services, ...)
  - Present use
- Long-term vision and goals
  - Ecology
  - Economical functions
  - Social functions
- Long-term action plan
- Maintenance plan (year-round)
- Monitoring plan

#### Park Management & Maintenance Plan

- Creation stakeholders
  - Project leader
  - Consultancy
  - Advisory committee
- Proces
  - Inventory
  - Drafts
  - Feedback
    - Advisory committee
    - Stakeholders
    - Neighbourhood participation
  - Definitive plan
- Final approval by the city council

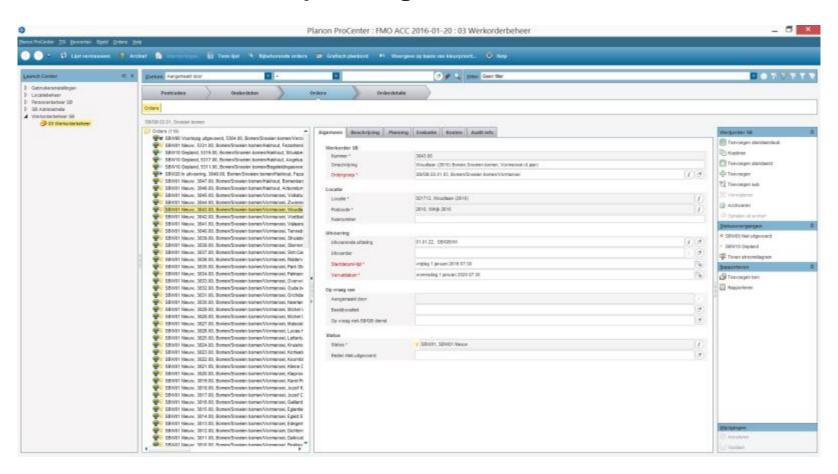
#### Management Instruments

Geovisia - inventory of city green



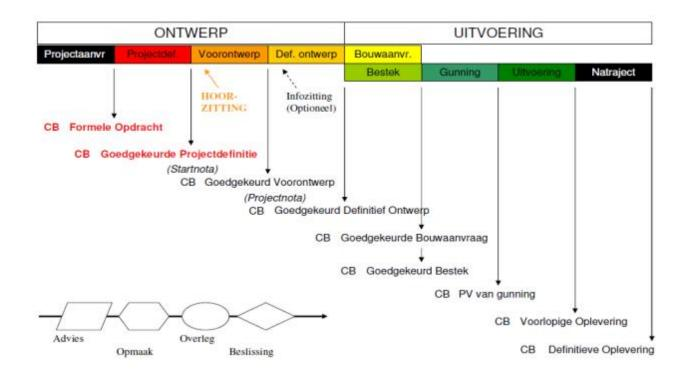
#### Management Instruments

FMO work order planning tool



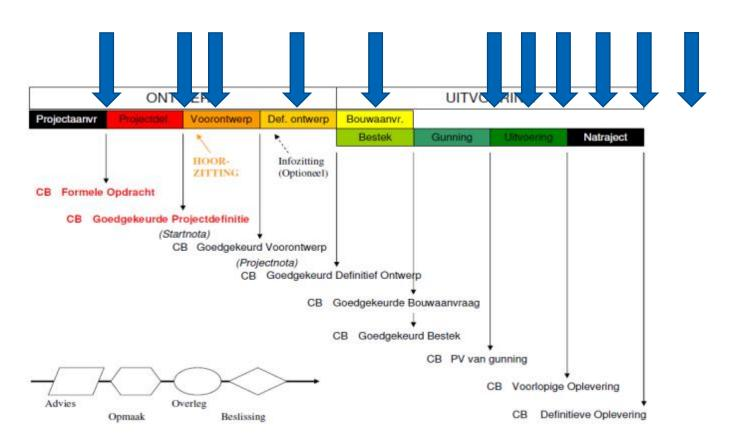
#### Management Instruments

Coördination committee for public spaces



#### Management Instruments

Coördination committee for public spaces



#### Management Instruments

#### POORT

- Calculation tool
- Year-round maintenance
- Long-term maintenance and interventions
- € 20.000,-/ha/year
- For every new design, intervention or change in public parks and public spaces
- Approved by the city council

### Park Management - topics

#### Topics on Sustainable Park Management

- Grassland
- Trees / forest
- Water Management
- Invasive plants
- Parcs for people

From short-grass lawn ...



... to species-rich hay meadow




... to species-rich hay meadow



### ... grassland borders




### Species-rich grassland



### Natuurpunt Label




### 'Clean borders' along park roads



### 'Clean borders' as a guidance



#### 'Clean borders' to reduce maintenance



'Clean borders' to increase accessibility



### Nature Based 'modelling' of new parks



### Nature Based 'modelling' of new parks




### Insect Hotel



### Adapted machines & techniques



### Forested area's



Forested area's: natural regeneration



Native Species: 'Native +'




### 'Veteran' trees



## Trees

### 'Veteran' trees





### Drought



### Infiltration in ponds




### Infiltration in Wadi's



### Restoration of waterways



### Water Storage



### **Invasive Plants**

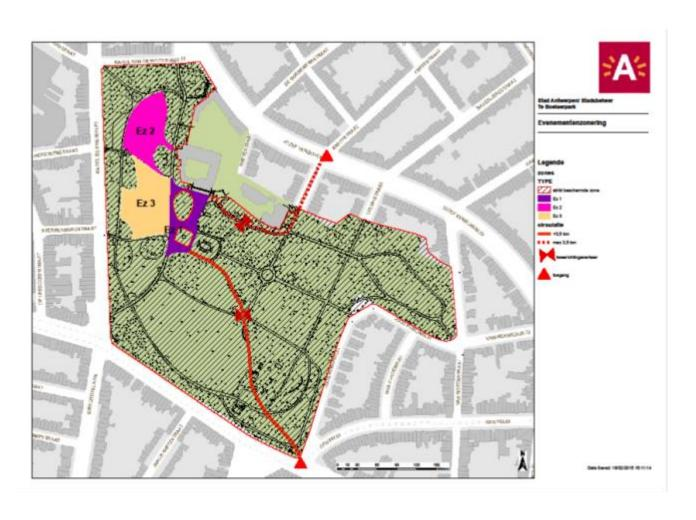
### Fallopia



#### Event area's



#### Event area's






### Permanent high-dynamic spots




Gardening



### Green pavement






#### Trees for the Future





#### Green walls



### Dock South



### **Dock South**

